# Real-time Impact-based Tsunami Forecast Facility Contribution to EW4ALL & Tsunami Ready

#### Shunichi KOSHIMURA

Deputy Director, International Research Institute of Disaster Science,
Tohoku University
CTO, RTi-cast, Inc.

RTi-cast was officially approved by JMA in March 2024, as a unique private-based impact-based tsunami forecast provider.

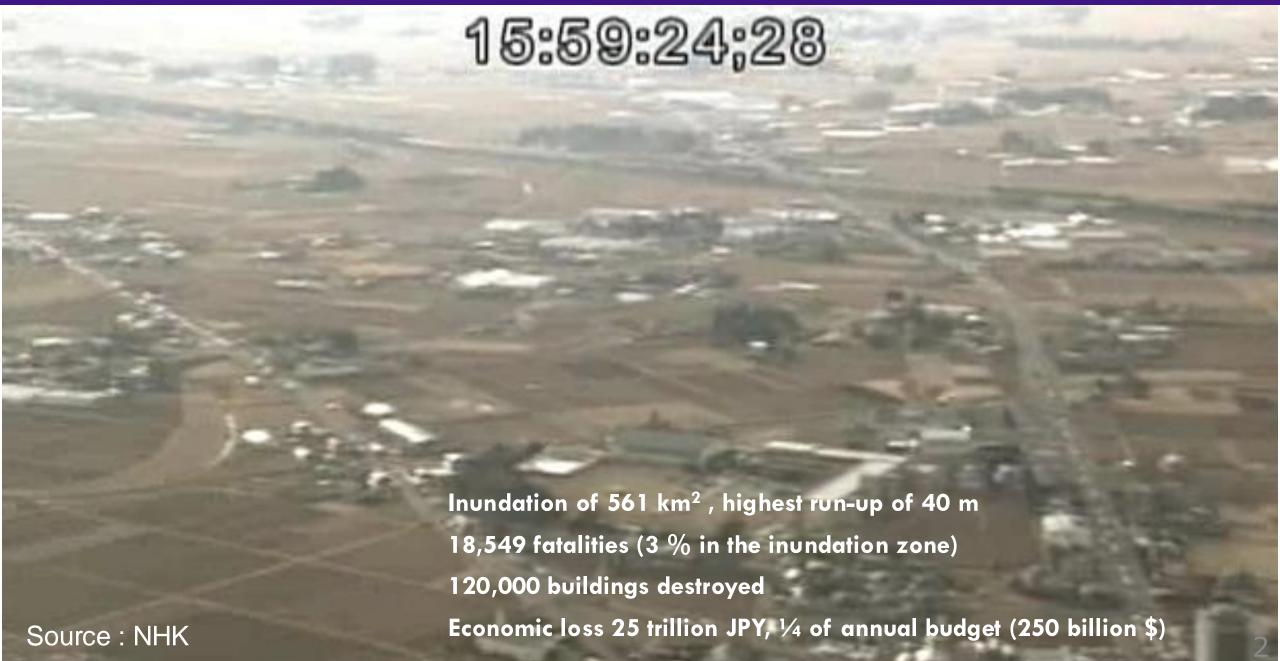








#### The 2011 Great East Japan Earthquake Tsunami



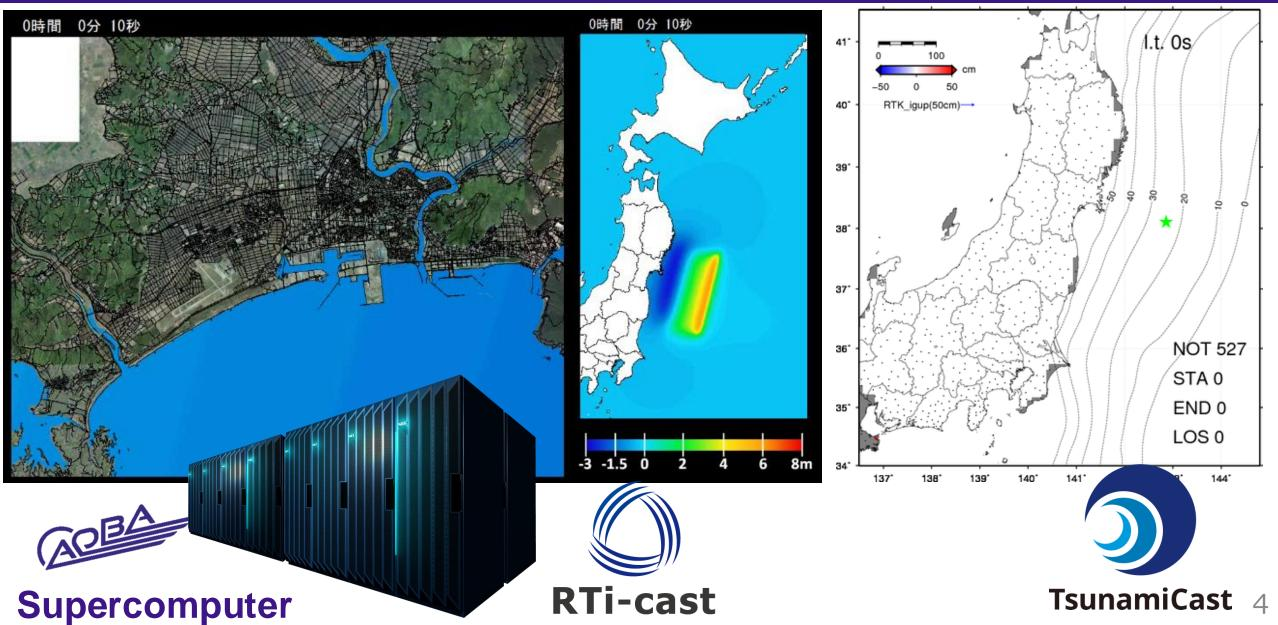
### **TsunamiCast** Real-time Impact-based Tsunami Forecast

- Tohoku University and partners developed a unique end-to-end impact-based tsunami forecast system (Generation-Inundation-Damage) with fully operational capability using supercomputer.
- RTi-cast, (est. in 2018) provides real-time tsunami inundation and damage forecast products (TsunamiCast) for responses of government organizations and commercial clients; insurance and transportation, etc.
- RTi-cast was approved by JMA in March 2024, as a unique privatebased impact-based tsunami forecast provider to support disaster

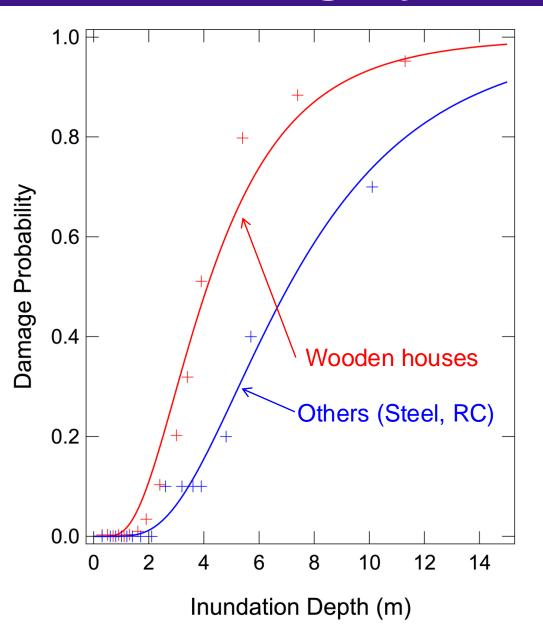
response.



## Operational GNSS-based Tsunami Inundation Forecast TsunamiCast<sup>TM</sup> by RTi-cast, Inc.



### **Tsunami Fragility Curves**



Koshimura et al. (2014)



#### Value of TsunamiCast

#### Real-time Tsunami Inundation and Damage Forecast

Supporting Resilience – Reduce Loss and Recover Quickly



- How many people are exposed?
- How many structures/infrastructures are damaged?
- How extensive disaster relief activities should be deployed?
- How much losses?



~minutes

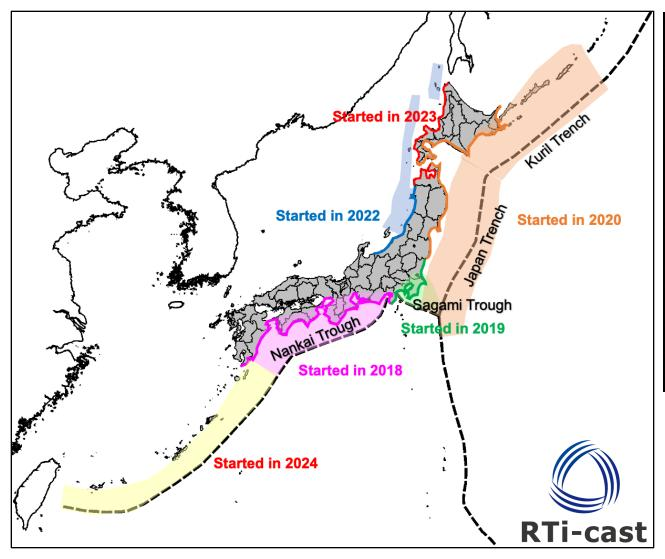


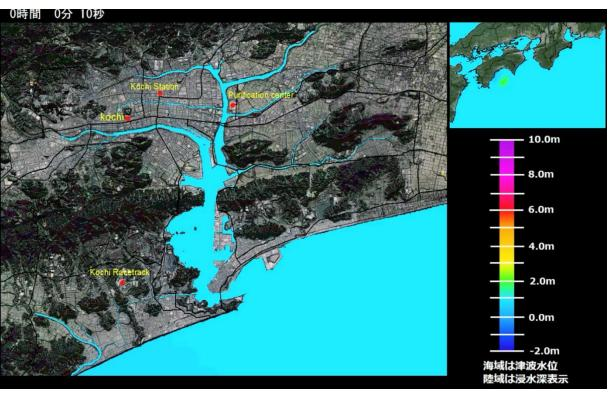
~hours



~days

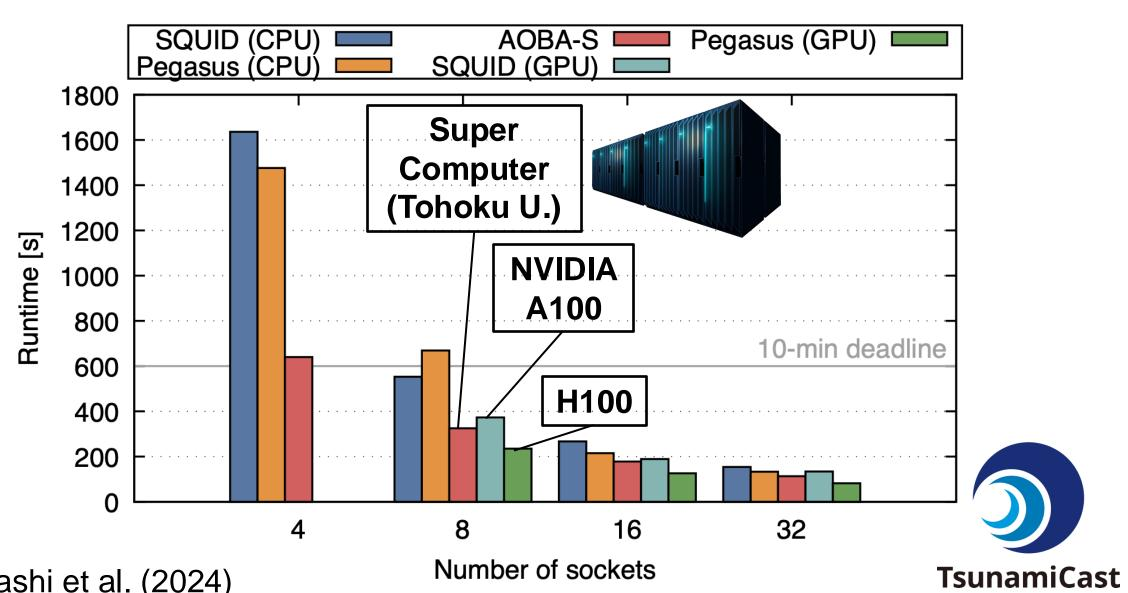
### Nation-wide Impact-based Tsunami Forecast System for Cabinet Office of Japan and Prefectural Government



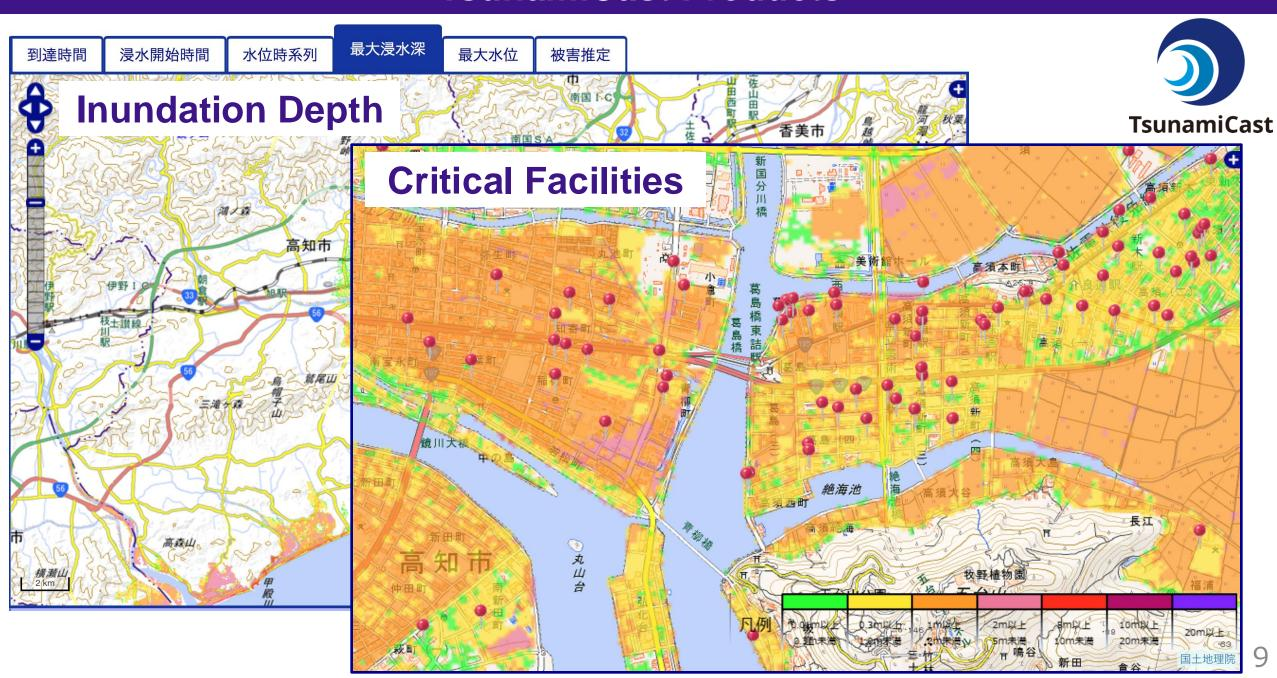




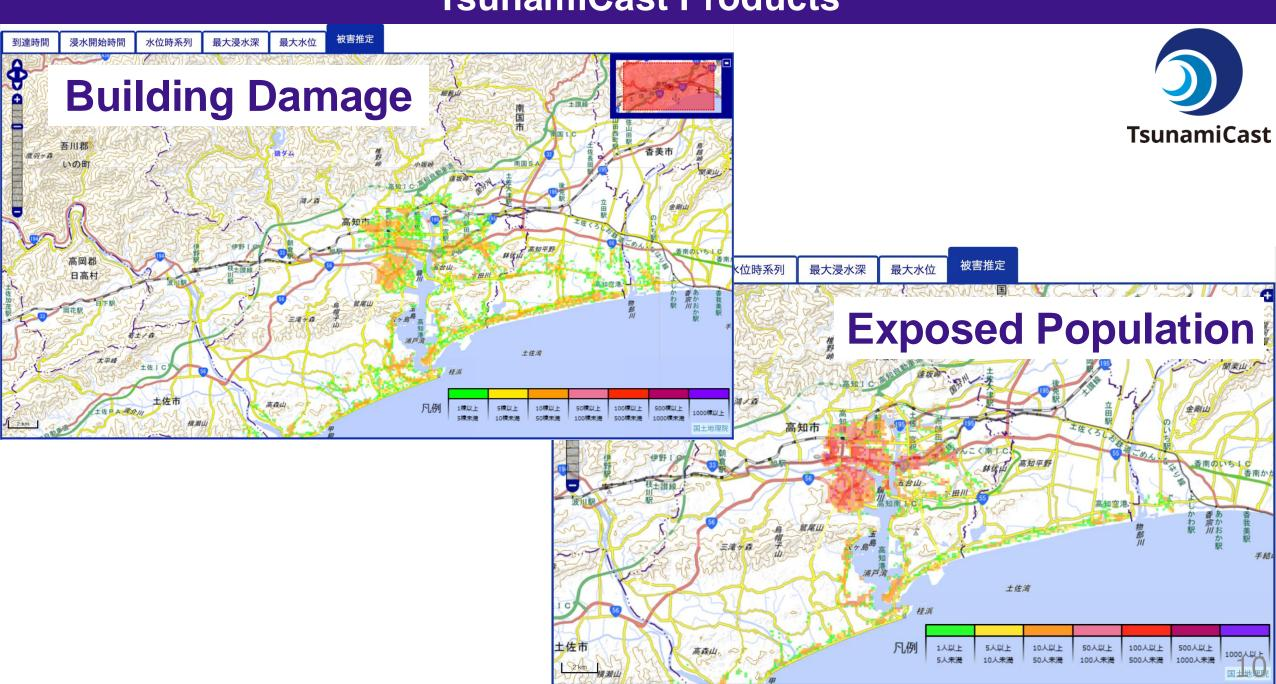
### Performance of TsunamiCast for Diverse Users Time to Complete 6-hour Forecast with 10m resolution



#### **TsunamiCast Products**

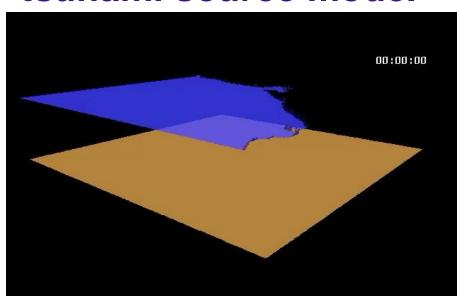


#### **TsunamiCast Products**



# Towards Global Real-time Impact-based Tsunami Forecast Facility

## Rapid determination of tsunami source model



## **Urgent computing capability (HPCI)**





- L1 Rectangular Fault w. Epicenter & Mw
- L2 CMT solutions (e.g. GCMT)
- L3 GNSS-based solutions (e.g. GFAST)
- L4 Offshore Data Assimilation (e.g. SMART cable)

## Generating map products





**ArcGIS Online** 



### **New Partnership**

#### **Supporting Message from AWS**

Mr. Ushio Usami
Country leader for the Amazon Web Services
(AWS) worldwide public sector in Japan.



### What We Propose?

Real-time Impact-based Tsunami Forecast Facility

To promote cooperation with private sector to develop new products and services to help accelerate Tsunami Ready.

"Endorse private sectors to accelerate the achievements of EW4ALL", says Prof. Dwikorita Karnawati (Head of BMKG)

#### Sendai Framework for Disaster Risk Reduction 2015 - 2030

- 1. Understanding disaster risk
- 2. Strengthening disaster risk governance
- 3. Investing in disaster risk reduction for resilience
- 4. Enhancing disaster preparedness for effective response

## Towards Global Partnership Potential Roles and User Definition

Global partners' role	National partners' role	Users
System Plan & Design System Development Computational Environment Mapping Environment Tsunami Source Modeling Verification Testing Operation	Liaison with users Merged Bathy/Topo Data Exposure Data Tsunami Source Modeling Fragility Models Tsunami Observation Verification Testing Operation	Government organizations Insurance industries Critical facilities Energy industries Logistics Transportation Supply chains

#### Product Levels Real-time Forecast

Level	Product Description	
LO	Simple tsunami propagation forecast : Arrival time, Maximum tsunami height.	
L1	Inundation forecast based on inundation modeling using finer merged bathymetry/topography grids.	
L2	Inundation and damage forecast based on inundation modeling with fragility models and exposure data using finer merged bathymetry/topography grids.	

## Product Levels Non-real-time Forecast

Level	Product Description	
L 1	Inundation forecast based on inundation modeling using finer merged bathymetry/topography grids with one maximum source scenario. (Tsunami Hazard Map, Evacuation Map)	
L2	Inundation and damage forecast based on inundation modeling and fragility models using finer merged bathymetry/topography grids with one maximum source scenario. (Loss estimation)	
L 3	Probabilistic inundation and Loss estimation with fake quakes (or equivalent ensemble rupture scenarios).	

## Thank you for your kind attention

### Terima kasih



#### **TsunamiCast Products**





#### **Standard Forecast Products**

- Inundation depth
- Building Damage
- Exposed Population

#### **Policy Design & Practice**

- Evacuation Route
- Search & Rescue Operations
- Medical Services
- Road Network Recovery Plans
- Relief Supplies Estimates

#### **Standard Tsunami Warning Messages**

#### **National Weather Service**



#### **JMA**

	Estimated maximum tsunami height		
	Numerical announcement	Expression in the case of the massive earthquake	
Major Tsunami Warning	10 m < <i>h</i>		
	5 m < <i>h</i> ≤ 10 m	Huge	
	3 m < <i>h</i> ≤ 5 m		
Tsunami Warning	1 m < <i>h</i> ≤ 3 m	High	
Tsunami Advisory	0.2 m ≤ <i>h</i> ≤ 1.0 m	_	