

2nd GOOS National Focal Points (NFP) Forum 24 October 2024, online

Session 2: Updates on national observing system by NFPs

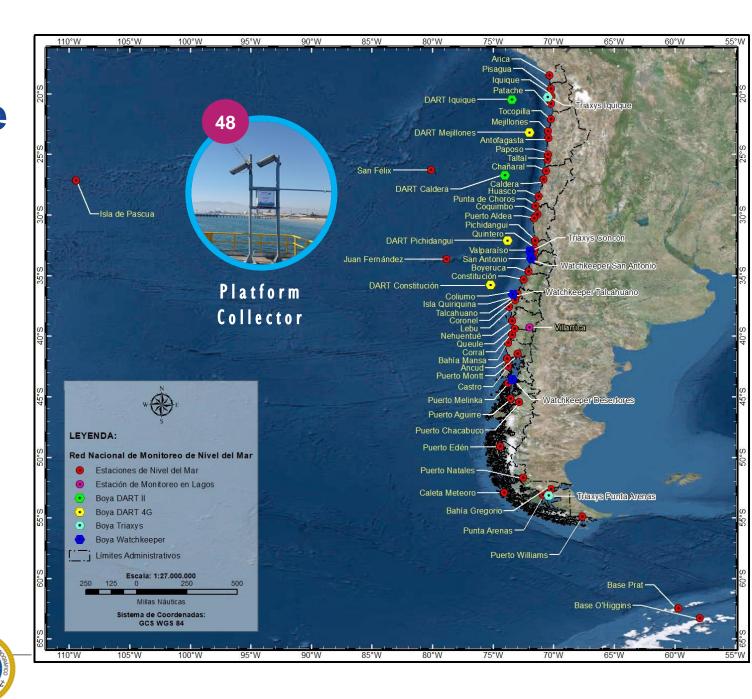
National Ocean Observing initiatives and UN Ocean Decade

LCDR Matias I. Sifon, Chilean Navy Hydrographic and Oceanographic Service

Chile

Current status of the National Ocean Observing Programme





Current status of the National Ocean observing programme







CIMAR 1 al 15

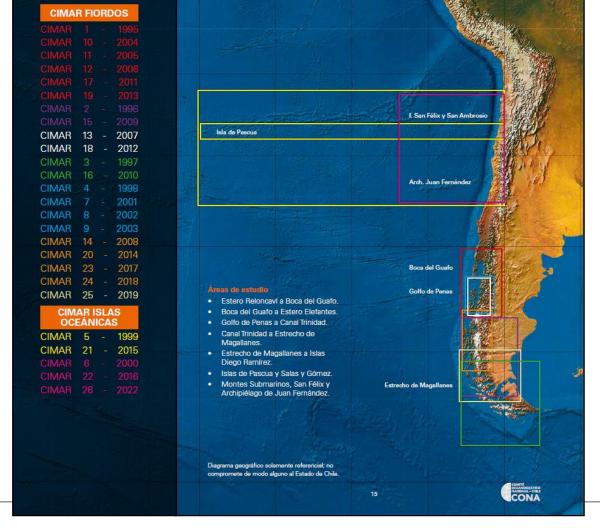


CIMAR 16 al 18

oceanographic 34 campaings

29 Research Cruises



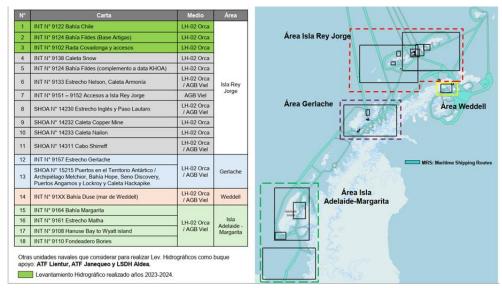




National priorities

- Geographic priorities
 - Antartica
- Priorities for ocean observing infrastructures
 - Coastal Platforms, Buoys, AUVs.
- Priorities for ocean information
 - Sea Level, Wind, Tw, Ta, BP, RH
- Priorities for future development of ocean observing capacity
 - big data Web portals







National coordination

National coordination structure

National Oceanographic Committee (CONA).

Linkage with:

- National observing programmes/systems
- Governmental agencies
- National ocean data, modelling, and ocean assessment activities, including IODE national representatives
- GOOS Observing networks
- GOOS Regional Alliance (GRA)
- GOOS Sponsors (IOC, WMO, UNEP, ISC)
- National committee of GCOS
- GOOS Programmes (SMART Cables)
- UN Ocean Decade
















OCEANOGRÁFICO

DECENIO DE LAS NACIONES UNIDAS DE LAS CIENCIAS OCEÁNICAS PARA EL DESARROLLO SOSTENIBLE

NACIONAL 2021-2030







Role of NFP

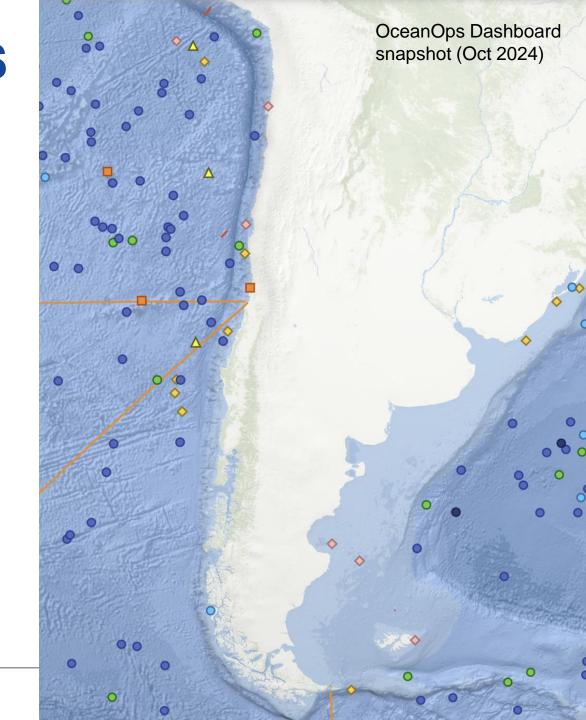
- This year our main focus :
 - Contribute to the implementation of national research priorities. This can be achieved through positions such as Head of the Oceanography Department, Member of CONA and ARIII of WMO/GOOS.
 - Make ocean observing networks visible through OceanOps.

- I can support other NFPs on:
 - Through our national participation in GRASP.
 - Through ARIII of WMO/GOOS



Support needed from GOOS

> Technical support from OceanOps (ongoing) to make national networks visible.







Thank you

