





AGITHAR's History

AGITHAR Inaugurated 04/2019

AGITHAR Ended 09/2023

• CIG 11/2023-10/2024

Period	Time	Total Amount
1	05/2019-04/2020	~110.000 €
2	05/2020-10/2021	0€
3	11/2021-10/2022	~138.000 €
4	11/2022-09/2023	~131.000 €
CIG	11/2023-10/2024	max. 125.000 €

Brussels, April 2019


















Berlin, July 2023

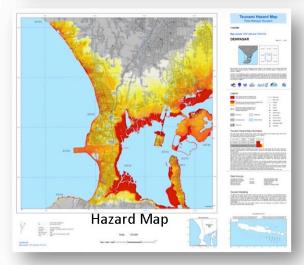




Challenges

- Assess, benchmark, improve, and document **methods** to analyze tsunami hazard and risk,
- Understand and communicate the uncertainty involved, and
- Interact with stakeholders in order to understand the societal needs and thus
- Contribute to their effort to minimize losses





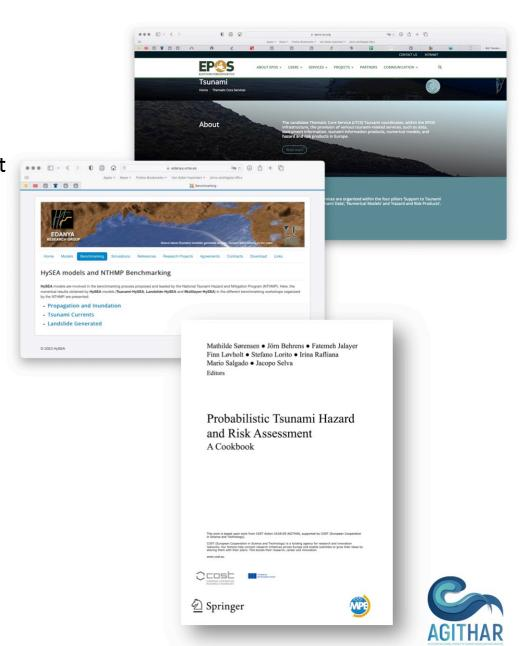
Lauterjung/Letz, 2017





Objectives

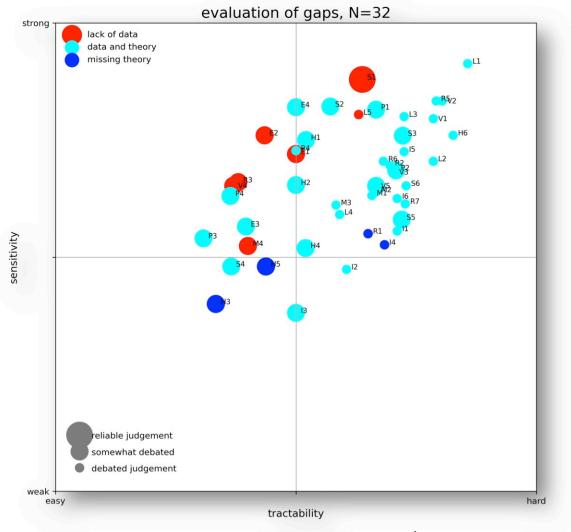
- Assessment and provision of a common inventory of PTHA and PTRA approaches
- Identification and development of performance metrics and test cases (benchmarks) for individual components
- Open Access data repositories with standardized interfaces
- Development of a structure for standardized PTHA and PTRA workflows
- Quality assurance for PTHA and PTRA
- Implementation and dissemination of PTHA and PTRA methods to stakeholders and end users
- Joint guideline development of workflows with stakeholders

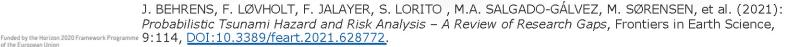






Results – D1: Research Gaps









Further Results

D4: Interdisciplinary cooperation research

D1: Risk communication



● ● ● □ - feart-10-949803.pdf ③ Q Q 宀 ② - □ ⊗ » Q

Rodder S and Schaumann F (2022), "It's something that I do every day." Exploring interdisciplinarity and stakeholder engagement in tsunami science. Front. Earth Sci. 10:949803. DOI:10.3389/feart.2022.949803. I. Rafliana, F. Jalayer, A. Cerase, L. Cugliari, M. Baiguera, D. Salmanidou, et al. (2022): Tsunami risk communication and management: Contemporary gaps and challenges. Int. J. Disaster Risk Reduction, 70:102771. DOI:10.1016/j.ijdrr.2021.102771.

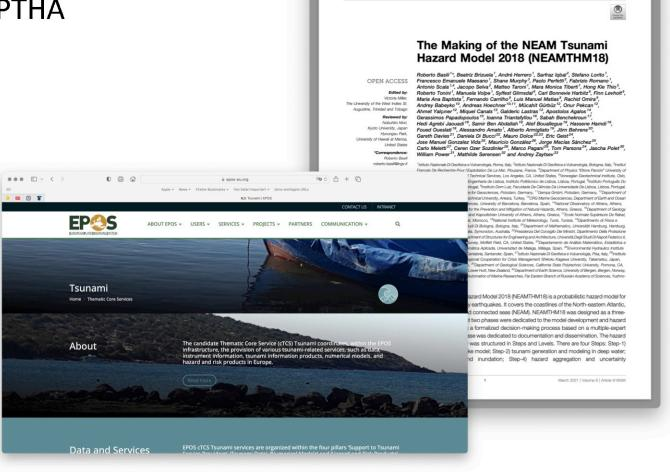




Further Results

D3: Repository

D2: Report on SPTHA



• • • feart-08-616594.pdf
Seite 1 von 29

frontiers

① Q Q ① 2 · · · · Q





Cookbook

Contents:

- Introduction
- Ingredients Chapters
- 25+ Recipes
- Extended References
- To be published by Springer Nature
- OpenAccess!

Mathilde Sørensen ● Jörn Behrens ● Fatemeh Jalayer Finn Løvholt ● Stefano Lorito ● Irina Rafliana Mario Salgado ● Jacopo Selva Editors

Probabilistic Tsunami Hazard and Risk Assessment A Cookbook

This work is based upon work from COST Action CA18109 AGITHAR, supported by COST (European Cooperation in Science and Technology).

COST (European Cooperation in Science and Technology) is a funding agency for research and innovation networks. Our Actions help connect research initiatives across Europe and enable scientists to grow their ideas by sharing them with their peers. This boosts their research, career and innovation.

www.cost.eu











About this book series

Book series

This series provides a variety of well-written books of a variety of levels and styles, highlighting the fundamental role played by mathematics in a huge range of planetary contexts on a global scale. Climate, ecology, sustainability, public health, diseases and epidemics, management of resources and risk analysis are important elements. The mathematical sciences play a key role in these and many other processes relevant to Planet Earth, both as a fundamental discipline and as a key component of cross-disciplinary research. This creates the need, both in education and research, for books that are introductory to and abreast of these developments. — show all

Mathematics of Planet Earth







Global Tsunami Model

Natural Resources

Canada

- proposed to the tsunami community at IUGG June 2015, discussed among partners in several meetings since (AGU, EGU...)
- Loose structure committing partners to the GTM through signing of Letter of Interest (Lol's)
- ~36 Partners signed LoIs, more interested (involved in meetings etc)
- INGV and NGI receive Lol's on behalf of GTM and perform majority of secretary work







Australian Government

Geoscience Australia













SCIENCE FOR RESILIENCE

NIED

防災科研













Ifremer







































USC Viterbi








































GTM Contributions

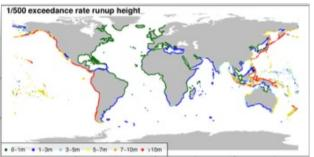
Related project results contributing to GTM:

- ✓ GAR15 global tsunami risk maps
 - Full tsunami risk analysis, but not disaggregation of hazard
 - Focused on losses estimation for nations
- **✓**TSUMAPS-NEAM
 - Tsunami hazard maps for DG-ECHO (European Civil Protection)
 - Makes use of GTM pool of experts: elicitation on critical, subjective choices (developing and weighting alternative models)
- ✓ New global tsunami hazard assessment finalized
 - Deeper analysis on earthquake model epistemic uncertainties



2015





Davies et al., GSL Special Publ. 2017



GTM Contributions

- ✓ Reviews of Geophysics
 - Probabilistic Tsunami Hazard Analysis (PTHA: multiple sources and global applications); Grezio et al., 2017
- ✓ GAR19 (https://gar.unisdr.org)
 - Global Assessment Report on Disaster Risk Reduction
 - Background Paper: Global Trends in Advancing Tsunami Science for Improved Hazard and Risk Understanding; Lovholt et al. 2019

Towards fulfilling implementation of the Sendai Framework for Disaster Risk Reduction (SFDRR):

- **✓**UNISDR
 - Words Into Action the tsunami hazard section
 - · Tsunami awareness day blog http://www.unisdr.org/2016/tsunamiday/
- ✓ Disaster Risk Mitigation Knowledge Centre (EC)
 - JRC reference document of natural hazards













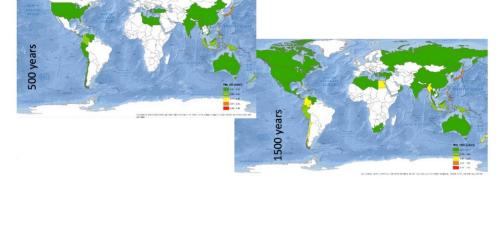














Development of GTM Association

- 03/24: General Assembly
- 04-07/24: Stakeholder Meetings
- Development of Mission/Vision
- Development of Business Model
- Development of Compliance/Structure

