

## **TSUNAMI AND CRITICAL INFRASTRUCTURE**

Harkunti P. Rahayu Chair of TTDMP – TOWS WG

TT Disaster Management and Preparedness Meeting, 28 February 2023





## Critical Infrastructure vs Seven Global Target of SFDRR (2015-2030)

#### Substantially Reduce by 2030:

- 1. Global disaster mortality  $\rightarrow$  100,000 global mortality rate.
- 2. Number of affected people globally  $\rightarrow$  100,000 people.
- 3. Direct disaster economic loss in relation to global Gross Domestic Product (GDP)
- 4. Disaster damage to <u>critical infrastructure</u> and <u>disruption of basic services</u>, among them health and educational facilities, including through developing *their resilience*

#### Substantially Increase by 2030:

- 5. Number of countries with national and local DRR (disaster risk reduction) strategies.
- 6. International cooperation to developing countries through adequate and sustainable support to complement their national actions for implementation of this Framework.
- 7. Access to multi-hazard early warning systems (MHEWS) and disaster risk information and assessments

## Basic Service vs Critical Infrastructures at Tsunami Prone Area

- 1. Transportation:
  - Airport
  - Port
  - Coastal Highway and Bridges
- 2. Energy:
  - Power Plant
- 3. Health:
  - Hospital with nuclear treatment
  - Pharmacy factory
- 4. Education:
  - Schools
- 5. Many others ... Hotels etc

## **Needs for Tsunami DRR to Coastal Infrastructure**

### Tsunami Impact in Sendai Airport, Miyagi Pref.

- The Sendai airport (both airside and lanside) was almost completely underwater, except for ATC (Airport Tower Control).
- No airplane can be seen, they have either been covered by the water or washed away by the tsunami waves.



### **Needs for Tsunami DRR to Coastal Infrastructure**



Ports: Fishing boats and vehicles are carried by a tsunami wave at Onahama port in Iwaki city

Coastal Road and Bridges: Miyako City (Iwate Pref) overtopping seawalls and flooding



### **Disaster Risk Reduction to Coastal Infrastructure**

### **Coastal roads and bridges:**



Example: Tsunami and Earthquake in Palu, Indonesia

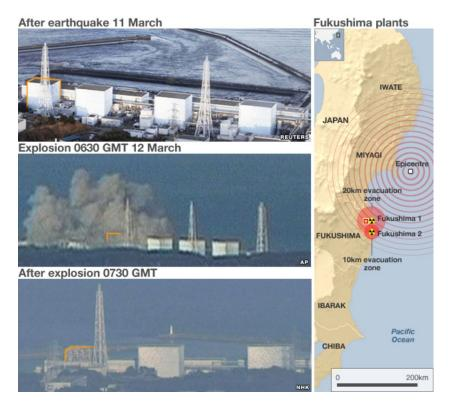
### **Coastal buildings:**



Example: Phi Phi hotel and its surronding on the devastated Phi Phi island, in southern Thailand 28 December 2004.

## **Disaster Risk Reduction to Coastal Infrastructure**

### **Coastal power plants:**



Example: Fukushima nuclear power plant

#### **Coastal wastewater treatment plants:**



Example: Coastal Wastewater Treatment Flood in Texas

## **Critical Point for Airport Resilience Intervention**

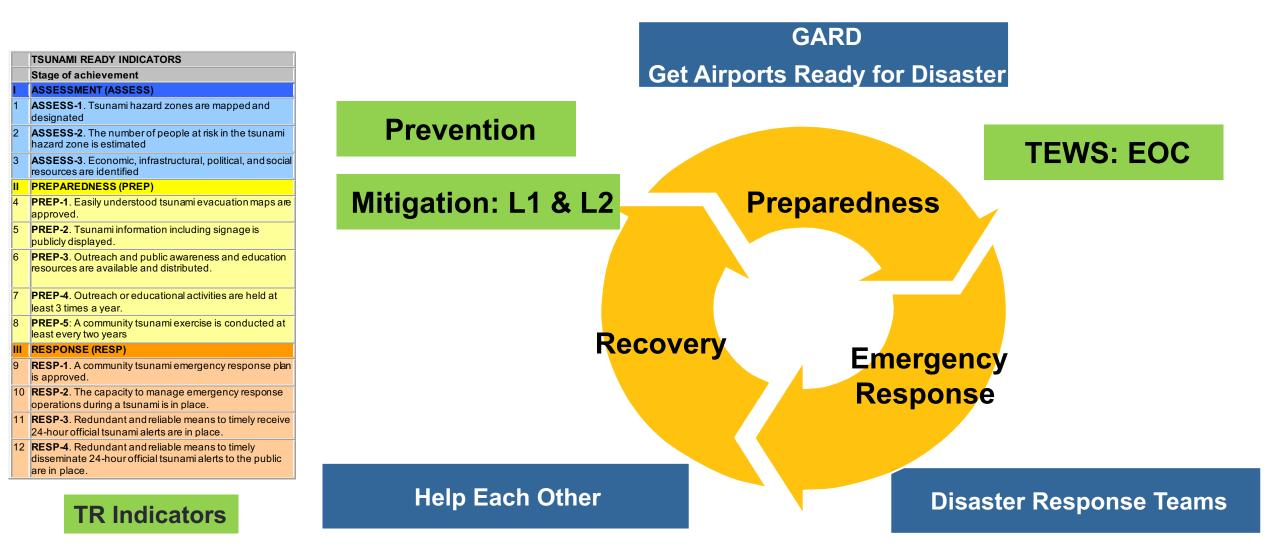
- 1. Disaster Prevention in infrastructure planning:
  - Coastal Protection
  - Tsunami DRR Based Coastal Land Use Planning
- 2. Disaster Mitigation in infrastructure Design
  - Airport Terminal Building → Earthquake and Seismic resistant Building ← Building Code
  - Critical Facilities
- 3. Disaster Preparedness & Tsunami Early Warning
  - AOC Airport Operation Center
  - ATC Airport Traffic Control Tower
  - Evacuation Plan
- 4. Disaster Responses
- 5. Disaster Recovery

## **Existing: Get Airport Ready for Disaster**



\* HEO is run by HR; additionally: many local projects in disaster response and recovery

# **Airport Ready for Tsunami**



### **TSUNAMI READY YOGYAKARTA INTERNATIONAL AIRPORT**


### Intervention on Structural **Design: Mitigation L1 and L2**

### Yogyakarta International Airport (YIA) Siap Jadi Area Evakuasi Bila Terjadi Gempa dan Tsunami

#### Table Top Exercise and Tsunami Drill for the Biennial Tsunami Exercise of the IOWave 2020








#### Table Top Exercise at the YIA

mat. 1 April 2022 19:41 WIE

Penulis: Sri Cahyani Putri | Editor: Kurniatul Hidayah



Simulasi mitigasi bencana gempa bumi yang dilakukan di kawasan YIA, Jumat (1/4/2022)





Tsunami Drill at the YIA, testing the Tsunami SOP and Tsunami **Evacuation Shelter** 

# Thank you ...