TSUNAMI READY COMMUNITY TONGA

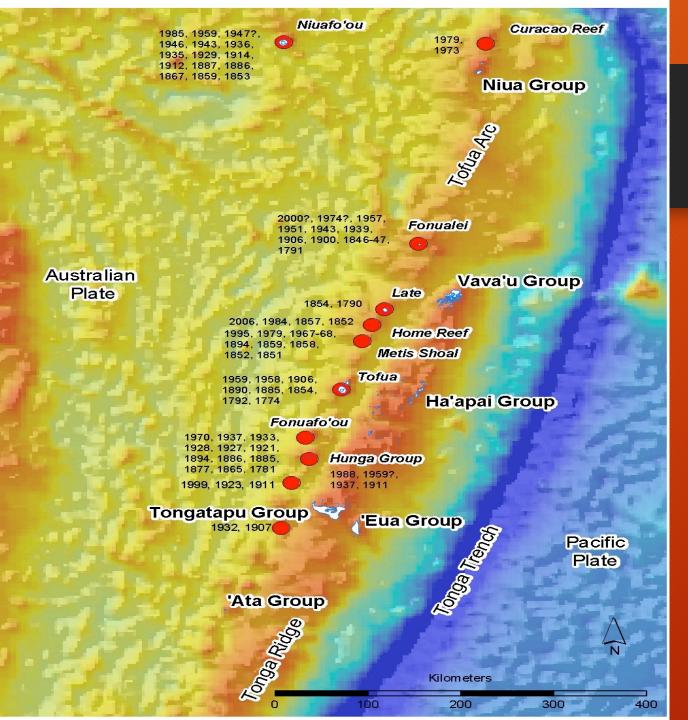


PTWS Regional Working Group on Tsunami Warning & Mitigation for Pacific Island Countries and Territories (WG-PICT-IX, 3-4 Feb, 2023

OUTLINE

- Tsunami Ready Communities
- What is in place
 - Institutional Arrangements & Community Engagements
 - Tsunami Sign Boards & Evacuation Routes
 - Tsunami Drills
 - Hazard Maps
 - Information, Education & Communication Resources





Tsunami Ready Communities




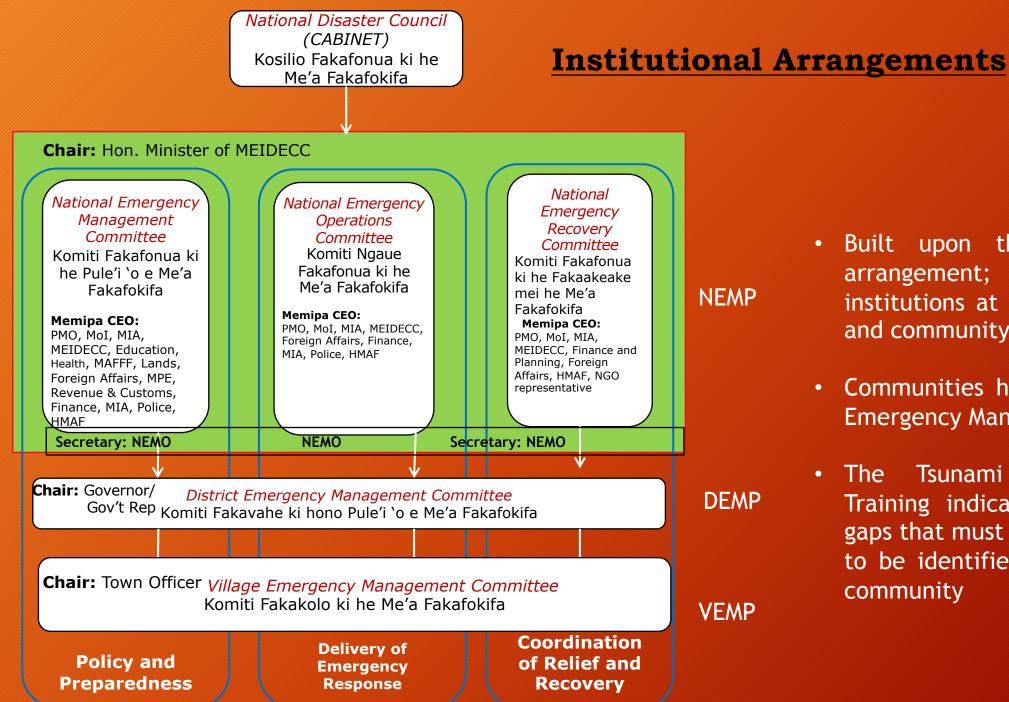
Island Group	Number of Communities
Tongatapu	16
'Eua	2
Ha'apai	13
Vava'u	5
Niua's	2
Total	38

* Note: While the numbers seem ambitious, the approach will be divided into phases as some initiatives are already in place

What is in place





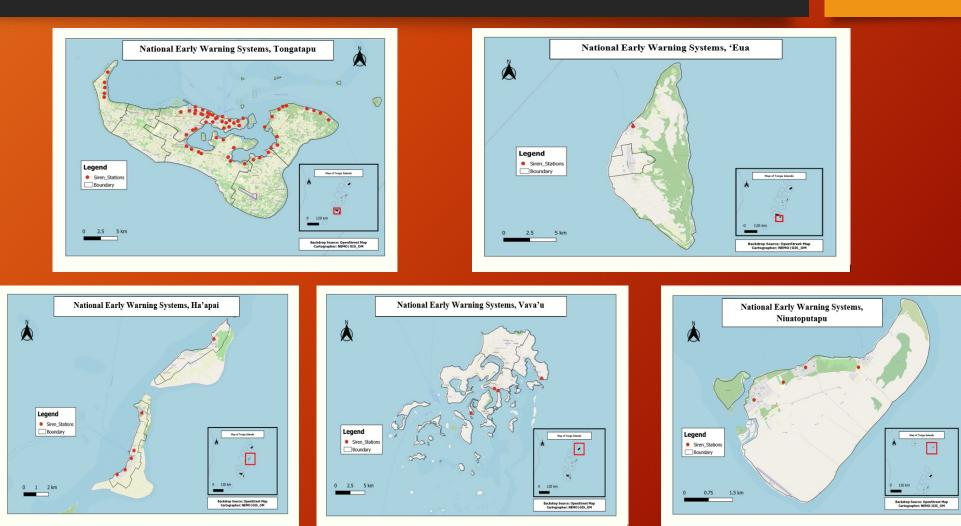


- Built upon the existing national the existing arrangement; institutions at the national, district and community level.
- Communities have their own Village **Emergency Management Plans, SOPs**
- Ready Community Tsunami Training indicator to identifies the gaps that must be completed in order to be identified as a tsunami ready community



National Early Warning System

Location	Quantity
Tongatapu	60
'Eua	1
Ha'apai	6
Vava'u	4
Niuatoputapu	4
TOTAL	75





Tsunami Sign Board & Route Signs



Location	Identified Funding
Tongatapu	NEMA
Outer Islands (HP, VV, Eua & Niua)	PREP

TSUNAMI DRILLS



Exercise Piha: 2013 Vahe Hahake Nukuleka - Afa

Exercise Safely to Safety: 2017 GPS Kolomotu'a

Exercise Safely to Safety: 2021 Lifuka Schools EOC at Ha'apai











Pictures 3 & 4: Children from the GPS Pangai evacuating their classrooms and following their evacuationroute to their assemble zones



Picture 5 & 6: Students from Tailulu and St. Joseph Colleges evacuating their school premises and following their evacuating routes to the assemble areas.



Pictures 7 – 10: Teachers from GPS Tongaleleka, Ha'apai High School, St. Joseph College, Tailulu College and GPS Pangai taking roll and final head count at each of their respective assemble areas.



Picture 11 – 13: First Responders from the Tonga Red Cross Society, His Majesty's Armed Forces, and Tonga Fire & Emergency Services helping distress students/child get to the assemble areas

GPS Tongaleleka, GPS Pangai, GPS Koulo, Haápai High School, Tailulu College and St. Joseph College students were the participants, with the First Responders supporting in the safe evacuation from the physical locations to the meeting points/assembly areas, with Tonga MET supporting with the broadcasting. Further instruction was disbursed by EOC in Lifuka.

Ha'apai's EOC was staffed by NEMO, the First Responders, MEIDECC Officers and volunteer officers from the Governor's Office and the Ministry of Revenue and Customs.



On Friday 5th November 2021, the World Tsunami Day was marked with program conducted by the Geo-Hazards Unit of Ministry of Land and Natural Resources, with the support of NEMO (with key focus on disaster risk management – prevention, mitigation, preparedness, response, recovery) and Tonga MET (with key focus on early warning systems).

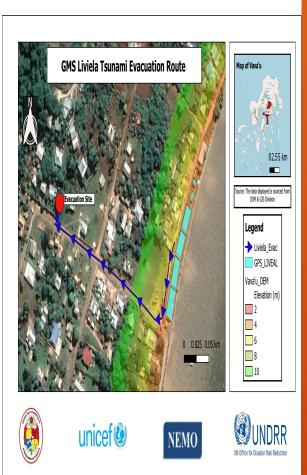


The exercise was made possible with the collaboration of all emergency agencies – HMAF, Tonga Police, Tonga Fire & Emergency Services, NEMO, Tonga Meteorological Services,



Highlights of Safely to Safety Tsunami Drill 2022

GPS Lifuka, Vava'u











GPS Nukuleka & GPS Navutoka











Tsunami Drill at Tongatapu















Emergency Operation Centre







Tsunami Hazard Maps









Information, Education & Communication Materials



IEC Materils	Status	Way Forward		NEMO PROTECT YOURSELF AND YOUR FAMILY IN THE EVACUATION CENTRE
 1 minute Radio Jingles (English, Tongan, Japanese, Fijian) 	Completed (currently on broadcast)	MandarinFrench	<section-header><section-header><section-header><section-header><section-header></section-header></section-header></section-header></section-header></section-header>	ALIXES SERVICE ALIXES THE THE CALL AND THE
1 minute videos	Completed - Local television, line ministries and private sectors	 Translation into Fijian, Japanese and Fijian. Tsunami Sign Boards sensitizaiton 		ALLESS DE LA LACK March 1998 March 1998
Social media tiles	Completed	Upload onto social media	BE PREPARED	
Brochures	Completed	Printing and dissemination	ALWAYS HAVE THE 72 HOUR EMERGENCY KIT READY	
phamplets	Completed	Printing and dissemination		Funded by UNICEF
Tsunami Sign Boards	Ongoing	installation		* Foreign Missions to Tonga assisted
Banners	Completed	Printing and dissemination	EMERGENCY CONTACTS NEMO 26340 TOLL FREE NUMBER 08006366	with the
Posters	Completed	Printing and dissemination	Be Prepared, Be Safe	translations

Tsunami Video Clips







Malo 'Aupito