

Commission

SUBREGIONAL WORKING GROUP FOR THE NORTH WEST INDIAN OCEAN (NWIO) Progress Report

Dr. Mohammad Mokhtari
Chair
23-24 November 2021

Subregional Working Group For The North West Indian Ocean (NWIO)



Terms-of-Reference

- 1. To evaluate capabilities and ascertain requirements of countries in the northwest Indian Ocean region for providing end-to-end tsunami warning and mitigation services within a multi-hazard framework and within the framework of the ICG/IOTWMS.
- 2. To promote and facilitate tsunami hazard and risk studies and research in the region.
- 3. To facilitate cooperation in the establishment and upgrading of seismic, sea level and GNSS stations and networks and communication systems in the region.
- 4. To facilitate improvement of the education programs on tsunami mitigation in the region.
- 5. To facilitate capacity building and the sharing of tsunami-related data and information in the region.


Members



- Chair: Dr. Mohammad Mokhtari (Iran)
- Vice-Chair : Ms V. Sunanda Manneela (India)
- Dr. Dipankar Saikia (India)
- Dr. Behnam Saeidi (Iran)
- Mr. AlYaqdhan Al-Siyabi (Oman)
- Mr. Jaifar Al-Busaidi (Oman)
- Mr. Ameer Hyder (Pakistan)
- Mr. Tariq Ibrahim (Pakistan)
- Major Muhammad Amjad Iqbal (Pakistan)
- Mr. Majed Naser Alshkeili (UAE)
- Mr. Ahmed Awad Alkatheeri (UAE)
- Mr. Mohammed Al-Eryani (Yemen)
- Mr. Ahmed Al-Jabal (Yemen)
- India DMO Representative tba

Current Group is composed of members representing NTWC & DMO from each of the Member states of India, Iran, Oman, Pakistan, United Arab Emirates, Yemen





Strengthening Tsunami Warning in the North West Indian Ocean through Regional Cooperation

Timely delivery of national tsunami warnings to at-risk coastal communities who are prepared to respond effectively (*Tsunami Ready*)

- Phase 1: Hazard & risk assessment and National tsunami warning chain development (India, Iran, Pakistan + Oman and UAE self-funded)
- Phase 2: Inundation and evacuation mapping capacity development
- Phase 3: At-risk coastal community preparedness

1. Progress on Activities UNESCAP Project



Phase 1: Hazard and risk assessment National tsunami warning chain development

Objectives

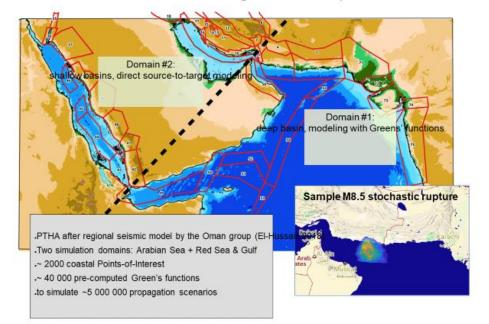
- 1. Better understanding of the risk knowledge to inform and underpin warning and mitigation systems in the NWIO to enable appropriate and effective community responses to the tsunami threat.
- 1. Expert Team 1 to jointly develop a seismo-tectonic model for the Makran region to be used for the unified PTHA. The main outcome should be a catalogue of representative tsunamigenic scenarios with recurrence rates. Principles of model construction will be defined (by end of December 2019).
- **2. Expert Team 2** to consider and identify tsunami propagation models, existing and required data sets, amplification factors, etc., to be used for the unified PTHA and future inundation modelling (by end of December 2019).
- **3. Expert Team 3** to provide guidance on inclusion of tsunamis generated by non-seismic effects such as landslides, mud volcanoes, etc.) and inclusion of Red Sea and Arabian/Persian Gulf in the proposed PTHA framework, or through other measures to inform risk assessments and decision makers (by end of May 2020).

1. Progress on Activities UNESCAP Project

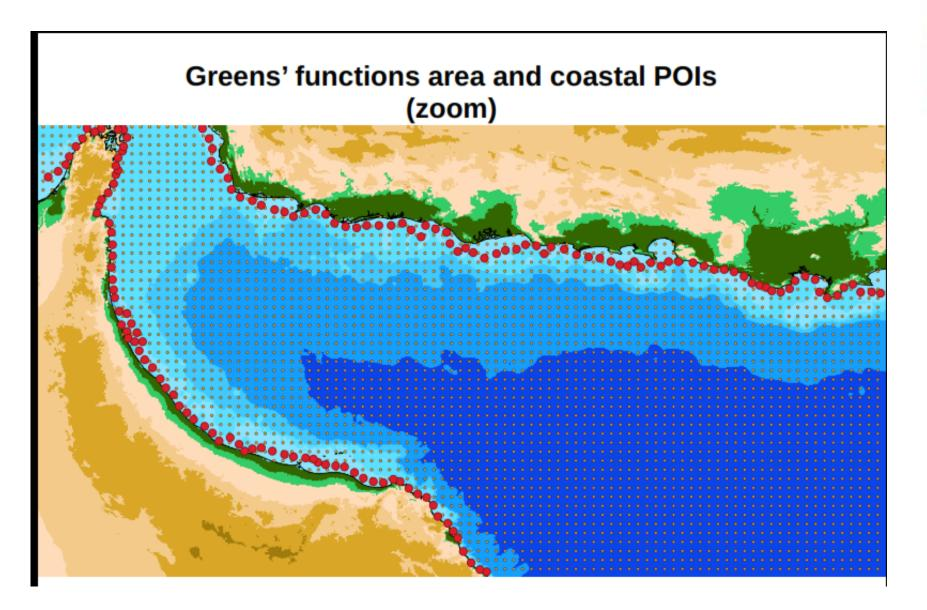


1.Better understanding of the risk knowledge to inform and underpin warning and mitigation systems in the NWIO to enable appropriate and effective community responses to the tsunami threat.

Probabilistic Tsunai Hazard Assessment extended over the whole region and all earthquake sources



- Meetings of the Makran Probabilistic Tsunami Hazard Assessment (PTHA) in (1)
 December 2019, (2) May, 2020 (3) June 2020 & (4) August 2020
- Virtual meetings after COVID-19 impact. No break in progress, but slowed down.
- Initial benchmark PTHA model simulations run at INCOIS [India] with guidance from GFZ [Germany], INGV and University of Malaga.
- Examining the possibility of the tsunami threat in the neighbouring Persian Gulf and Red Sea.
- Working towards data exchange through MOUs
- To consider hazard from atypical tsunamis from non-seismic sources (eg submarine landslides)

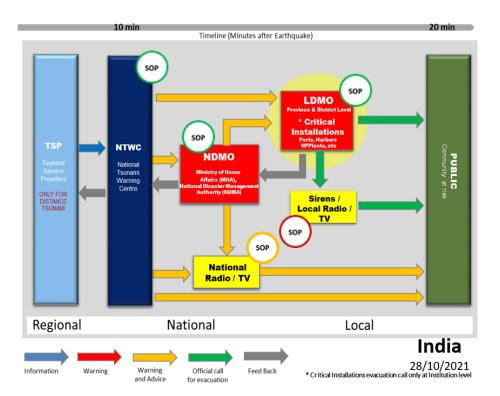




1. Progress on Activities UNESCAP Project



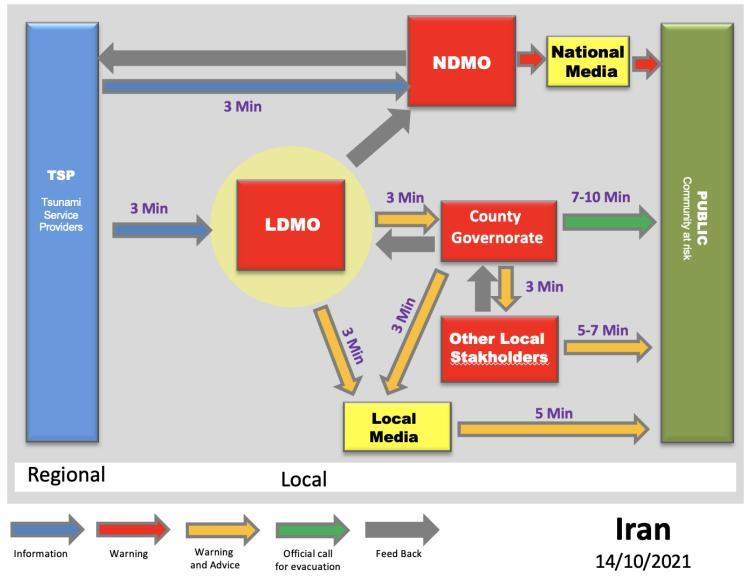
2. Improvement of warning services at NTWC level and the organization of the national warning chains to assure timely warnings.



- Key stakeholders involved in the national tsunami warning chains brought together to enhance ownership, communication and coordination across national and local levels
- Series of virtual National Consultative Meetings with India, Iran, Oman, and Pakistan
- National tsunami warning chains developed, tested and refined for each country
- Evolution of national tsunami warning chains at different stages between the countries
- Standard Operating Procedures (SOPs) completed or in development for NTWCs, DMOs, and Broadcast Media
- Pilot communities identified and Local Disaster Management Organisations and other stakeholders engaged
- Several Workshops and Webinars: February 2020, November 2020, June 2021, September 2021, twice in October 2021,
- COVID-19 guidelines provided to all IOTWMS Member States in 2020

3 Min 16 Min

Timeline for the first warning message in case of near-field threats (Minutes after EQ)





1. Progress on Activities IGCP Project



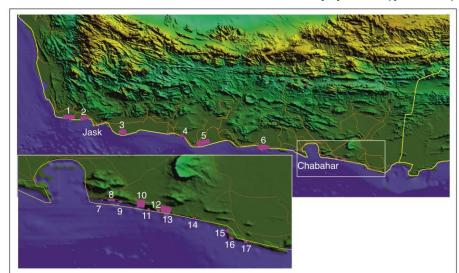
West Makran Paleo-tsunami Investigation

Objectives

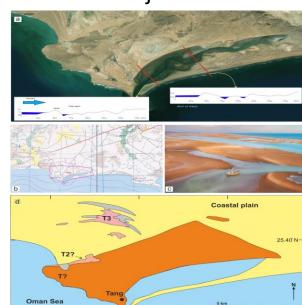
Investigate the relationship between great earthquakes and associated tsunamis in Makran Subdcution Zone, duration of the tsunami recurrence, probability of it happening in populated places, identification of the most affected places, extent of the potential damage, time needed for tsunami hazard alert, probability of major earthquakes occurrence, leading to the reduction of humanitarian and property damage.

 Develop a building stone for further analysis to support the identification of the most probable tsunami occurrence from geological point of view, including identification of the major locations

that have been affected by past (paleo) tsunami



The first workshop was held virtually on October 29, 2021



1. Progress on Activities



Status of Action Items from Intersessional Steering Group December 2020

SI No.	Actions & Recommendations	Status
1	Requests the ICG/IOTWMS to encourage all Member States to work on their tsunami warning chain with a view to minimize the number of steps (between the NTWC and Public) in the warning chain, and with clear authorization of responsibilities amongst the NTWCs, NDMOs, LDMOs and Public.	As part of UNESCAP Project Warning Chains of all MSZ member states were refined and SOPs are being prepared
2	NWIO-WG member states are urged to exchange real-time data with the TSPs. It is also strongly suggested to go toward the multi-lateral.	Currently bi-lateral agreements between member states is in progress
3	The reaction to atypical tsunami events needs to be incorporated into tsunami early warning systems including community evacuation and emergency plans.	'Atypical' events needs to be further studied to incorporate them in TEWS
4	On-job training also needs to be initiated among NWIO member countries, may be when international travel is safe we can start with one by one member state.	Member states to consider after COVID-19 situation comes under control
5	Initiate building knowledge-based database of risk assessment (approaches adopted for hazard, vulnerability and risk assessment) that is accessible to all Member States (possibly IOTIC site or other portal).	Yet to initiate. NWIO will coordinate with IOTIC
6	Paleotsunami study has been initiated in Iran by the University of Hormozgan, to be extended in the region, this can help us to know more historical seismicity and also achieve the required Mmax for hazard studies.	Frist workshop conducted in October. To be extended to other member states in future
7	Encourage the participation of North West Indian Ocean representatives in webinars and workshops with a focus on the Makran region.	On going
8	Chairs of WG1, WG2, WG-NWIO, and Task Teams to prepare a proposal for UN Ocean Decade with support from IOTIC and the Secretariat for enhancement by the Steering Group. Consider focusing on 1) Near-field tsunami warning and mitigation including: transforming tsunami warning services through new technology (GNSS, smart cables) through to community preparedness and infrastructure; and/or 2) Tsunami monitoring gaps in NWIO. In-particular enhancing the observing networks, PTHA development, and data sharing. These activities could be expanded to the entire Indian Ocean basin	On going
9	Working Groups to review the recommendations of the Capacity Assessment of Tsunami Preparedness: Status report 2018.	To review
10	WG-2 and WG-NWIO to provide advice to Makran project team on harmonisation issues of NTWC products and warnings in the NWIO	Completed

2. Challenges



- Identifying all potential sources of tsunami in Makran Subduction Zone and the earthquake source parameters (may need some extra funding).
- Assess and mitigate local tsunami threat
- Maintaining effective national tsunami warning chains for rare events such as tsunami
- Integrating national tsunami warning chains with other multi-hazard frameworks
- Timeliness of tsunami warnings for near-field tsunami events
- Need to further research the seismicity of the region and how to include features such as splay faulting in the PTHA
- To include atypical tsunamis in the PTHA
- Optimal network design for Data Sharing seismic, GPS and tidal Gauge,.....
- Strengthening of observation network with advanced technologies (GNSS/SMART Cables/OBS etc.)
- Strengthening tsunami awareness and preparedness especially for near-field threat, here the local languages play an important rule and it is important to get engaged in this.

3. Way Forward & New Opportunities



- Phase 2 UNESCAP Project funded and to start late 21/early 22
- Paleo-tsunami project the phase one "site selection" the report being submitted to IGCP, it is 5 years project which is a regional project (India, Pakistan, Oman and Iran)
- Utilize National Tsunami Working Groups established by UNESCAP Project to further coordinate, maintain and develop national tsunami warning chains. A new chapter has been established In Iran to strengthen the local level SOP, this should be furthered.
- Utilize national and next IOWAVE exercises to test and enhance national/local tsunami warning chains
- Engage local communities in pilot areas identified by UNESCAP Project
- Tsunami Ready implementation
- Ocean Decade Tsunami Program
- Source parameters some further work/some international funding as now the national funding become more difficult to obtain.



