







## WESTERN TROPICAL ATLANTIC REGION REGIÓN ATLÁNTICO TROPICAL OCCIDENTAL RÉGION ATLANTIQUE TROPICALE

# U.S. Integrated Ocean Observing System (IOOS)

OCCIDENTAL F

CARL GOULDMAN | SEPTEMBER 2021



HTTPS://IOOS.NOAA.GOV/

One Planet, One Ocean / Un Planeta, Un Océano / Une planète, un





## LEGISLATION

## Authorizing legislation

Integrated Coastal Ocean Observing System (ICOOS) Act (P.L. No 111-11, March 2009) Coordinated Ocean Observations and Research Act (P.L. No 116-271, December 2020)

## Mission Areas

- Predicting Weather & Climate variability
- Safe and Efficient Transportation and Commerce
- Preparedness, Risk Reduction, and Resilience for Coastal Communities
- Healthy ecosystems and water quality

**Supporting Decisions Every Day!** 













## U.S. IOOS: PROGRAM OVERVIEW

Partnership effort that leverages dispersed national investments to deliver ocean, coastal and Great Lakes data relevant to decision-makers.

### **Global Component**

- US contribution to Global Ocean Observing System (GOOS)
- 1 of 15 Regional Alliances of GOOS



### **National Component**

- 17 Federal agencies
  - Coordinated by the Interagency Ocean Observation Committee (IOOC)
  - NOAA is the lead federal agency & houses the U.S. IOOS Office



### **Regional Component**

- 11 Regional Associations
  - Stakeholder driven
  - Academia, state/local/tribal government, private industry















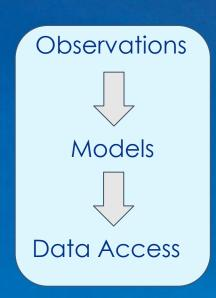


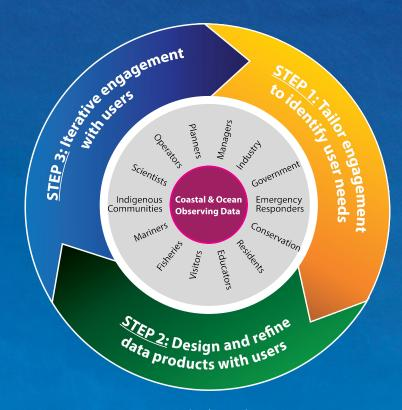
REGIÓN ATLÁNTICO TROPICAL OCCIDENTAL

RÉGION ATLANTIQUE TROPICALE OCCIDENTALE

## How does this System work - U.S. IOOS Regional to Global







State, Local, Tribal Governments; profit & non profit industries; and academia

From Ocean Obs '19 White paper: Melissa Iwamoto PacIOOS (et al.)

- Connection from the national backbone to regional stakeholder needs
- Certified RAs expand available federal data resources for all users







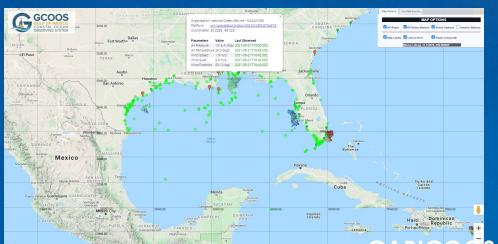


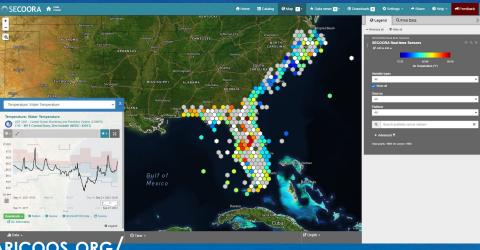


## IOOS REGIONAL OBSERVING, MODELING, TOOLS, SERVICES (CO-DESIGNED)

GCOOS - https://data.gcoos.org/

## SECOORA - https://portal.secoora.org/





CARICOOS - https://www.caricoos.org/













**WESTERN TROPICAL ATLANTIC REGION** 


REGIÓN ATLÁNTICO TROPICAL OCCIDENTAL

RÉGION ATLANTIQUE TROPICALE OCCIDENTALE

# Our primary (but not only!) observing assets...

IOOS supports a national high-frequency radar network and provides for operation and maintenance of observing assets in U.S. coastal & territorial waters.

### Fixed Moorings & Buoys





Sub-surface gliders

### HF Radar





Ships

### **Shore Stations**





Water Levels











**WESTERN TROPICAL ATLANTIC REGION** REGIÓN ATLÁNTICO TROPICAL OCCIDENTAL

RÉGION ATLANTIQUE TROPICALE OCCIDENTALE

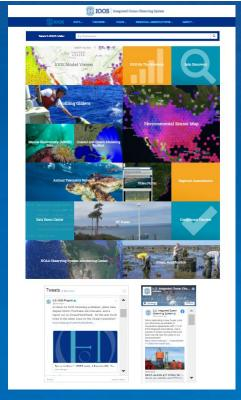
## **OPEN DATA AND HOW TO ACCESS**



**Regional Portals:** 11 RA portals integrate data at a local level and provide tailored products for stakeholders



**Program portals & data assembly centers:** gliders, animal telemetry, high-frequency radar, and more!



ioos.us

A central portals



**Sensor Map:** a 2 week cache of real-time observations from 108 providers



**IOOS Model Viewer:** Visualize and access model hindcast/forecast information and compare to observations











WESTERN TROPICAL ATLANTIC REGION
REGIÓN ATLÁNTICO TROPICAL OCCIDENTAL
RÉGION ATLANTIQUE TROPICALE OCCIDENTALE


## NOAA EXTRATROPICAL SURGE & TIDE - NOW AVAILABLE GLOBALLY

NOAA/NOS' model is, to our knowledge, the highest resolution operational global surge model available today. Coastline resolution is at least 1.5 km, up to 80 m globally.

Now, focusing on 1) providing even higher resolution (25 m) in key U.S. ports; 2) improving model bathymetry & shoreline

### **Extratropical Storm Surge & Tide Operational Forecast System (ESTOFS)**

- Advanced CIRCulation (ADCIRC) core hydrodynamic model
- Provides 7-day water level forecasts
- Driven by NOAA Global Forecast System (GFS) atmospheric model (10 m winds, mean SLP, sea ice)
- Provides water level forecast guidance: tides, storm surge, and their combination
- 4 cycles a day: 00, 06, 12, and 18 UTC







U.S. East Coast



NOAA/NOS' Office of Coast Survey



Intergovernmental Oceanographic







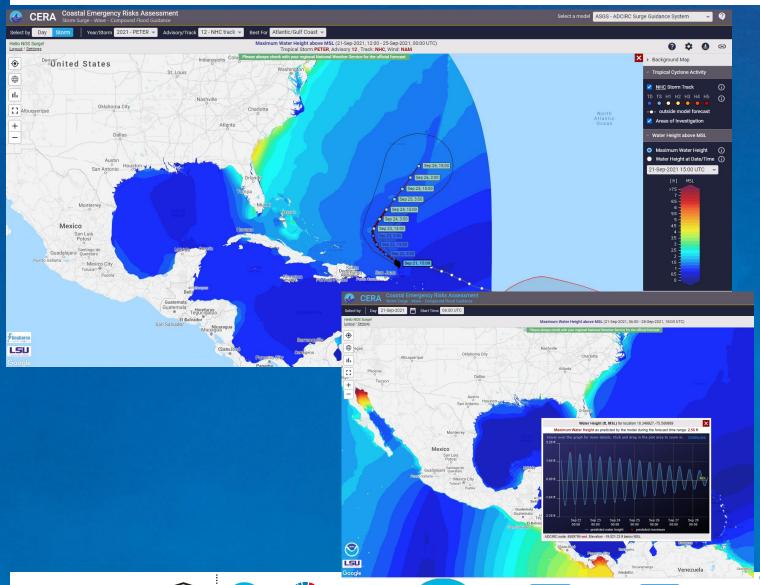
WESTERN TROPICAL ATLANTIC REGION
REGIÓN ATLÁNTICO TROPICAL OCCIDENTAL

RÉGION ATLANTIQUE TROPICALE OCCIDENTALE

Guam



## How to access Global ESTOFS results



- 1. Go to the CERA web portal at https://cera.coastalrisk.live
- 2. Click on the "Sign up" link next to the red "Login" button at the top left.
- 3. Register for a Login.
- 4. Once you receive your login credentials, click on the red "Login" button at the top left of <a href="https://cera.coastalrisk.live">https://cera.coastalrisk.live</a> and log in using your registered username and password.
- 5. Once logged in, click on the "Select a model" dropdown menu at top right and click on "ESTOFS - NOAA Extratropical Surge & Tide"
- 5. Explore the zoomable web interface!

Contact: Greg Seroka NOAA Coast Survey Development Lab














**WESTERN TROPICAL ATLANTIC REGION** REGIÓN ATLÁNTICO TROPICAL OCCIDENTAL RÉGION ATLANTIQUE TROPICALE OCCIDENTALE











**WESTERN TROPICAL ATLANTIC REGION** 

REGIÓN ATLÁNTICO TROPICAL OCCIDENTAL

RÉGION ATLANTIQUE TROPICALE

# **MUCHAS GRACIAS**

THANK YOU

MERCI BEAUCOUP

One Planet, One Ocean / Un Planeta, Un Océano / Une planète, un océan







ioos.noaa.gov | | ioos.us



# Legislation

## **Authorizing legislation**

Integrated Coastal Ocean Observing System (ICOOS) Act (<u>P.L. No 111-11</u>, March 2009) Coordinated Ocean Observations and Research Act (<u>P.L. No 116-271</u>, December 2020)

## **Mission Areas**

- Predicting Weather & Climate variability
- Safe and Efficient Transportation and Commerce
- Preparedness, Risk Reduction, and Resilience for Coastal Communities
- Healthy ecosystems and water quality

Supporting Decisions Every Day!



# **U.S. IOOS: Program Overview**

### **Global Component**

Partnership effort that leverages dispersed national investments to deliver ocean, coastal and Great Lakes data relevant to decision-makers.

- US contribution to Global Ocean Observing System (GOOS)
- 1 of 15 Regional Alliances of GOOS



## **National Component**

- 17 Federal agencies
  - Coordinated by the Interagency Ocean Observation Committee (IOOC)
  - NOAA is the lead federal agency & houses the U.S. IOOS Office



## **Regional Component**

- 11 Regional Associations
  - Stakeholder driven
  - Academia, state/local/tribal
  - government, private industry

























































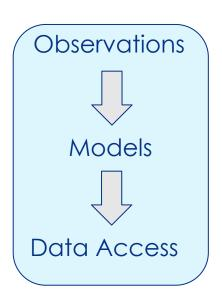




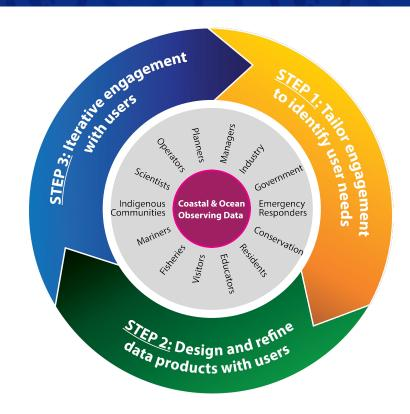


# How does this System work - U.S. IOOS Regional





- State, Local, Tribal Governments; profit & non profit industries; and academia
- Connection from the national backbone to regional stakeholder needs
- Certified RAs expand available federal data resources for all users

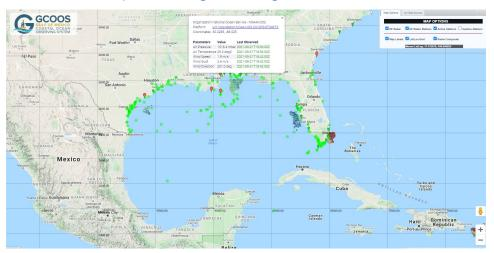


From Ocean Obs '19 White paper: Melissa Iwamoto PaclOOS (et al.)

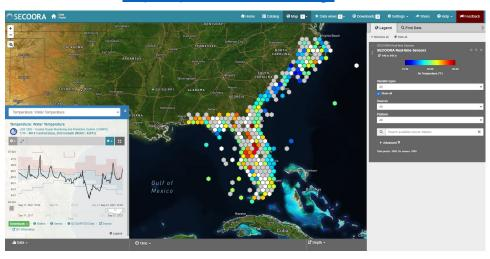


## IOOS Regional observing, modeling, tools, services (co-designed)

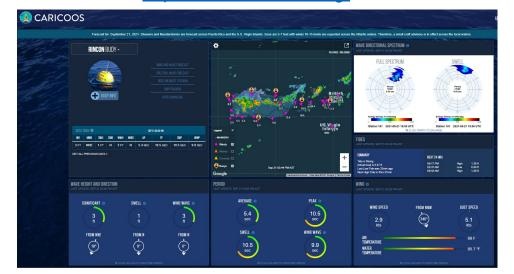
### GCOOS - <a href="https://data.gcoos.org/">https://data.gcoos.org/</a>



### SECOORA - https://portal.secoora.org/



### CARICOOS - <a href="https://www.caricoos.org/">https://www.caricoos.org/</a>





# Our primary (but not only!) observing assets...

IOOS supports a national high-frequency radar network as well as providing for operation and maintenance of observing assets in U.S. coastal & territorial waters.

Fixed Moorings & Buoys





Sub-surface gliders

HF Radar





Ships

Shore Stations





Water Levels

DIOOS | EYES ON THE OCEAN

# ...what we do with that data (and how to access it!)...



**Regional Portals:** 11 RA portals integrate data at a local level and provide tailored products for stakeholders

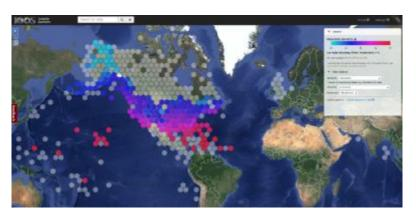


**Program portals & data assembly centers:** gliders, animal telemetry, high-frequency radar, and more!



ioos.us

a central portals



**Sensor Map:** a 2 week cache of real-time observations from 108 providers



IOOS Model Viewer: Visualize and access model hindcast/forecast information and compare to observations

# for WTA? Global ESTOFS - NOAA Extratropical Surge & Tide


NOAA/NOS' model is, to our knowledge, the highest resolution operational global surge model available today. Coastline resolution is at least 1.5 km, up to 80 m globally.

Now, focusing on 1) providing even higher resolution (25 m) in key U.S. ports; 2) improving model bathymetry & shoreline

### **Extratropical Storm Surge & Tide Operational Forecast System (ESTOFS)**

- Advanced CIRCulation (ADCIRC) core hydrodynamic model
- Provides 7-day water level forecasts
- Driven by NOAA Global Forecast System (GFS) atmospheric model (10 m winds, mean SLP, sea ice)
- Provides water level forecast guidance: tides, storm surge, and their combination
- 4 cycles a day: 00, 06, 12, and 18 UTC





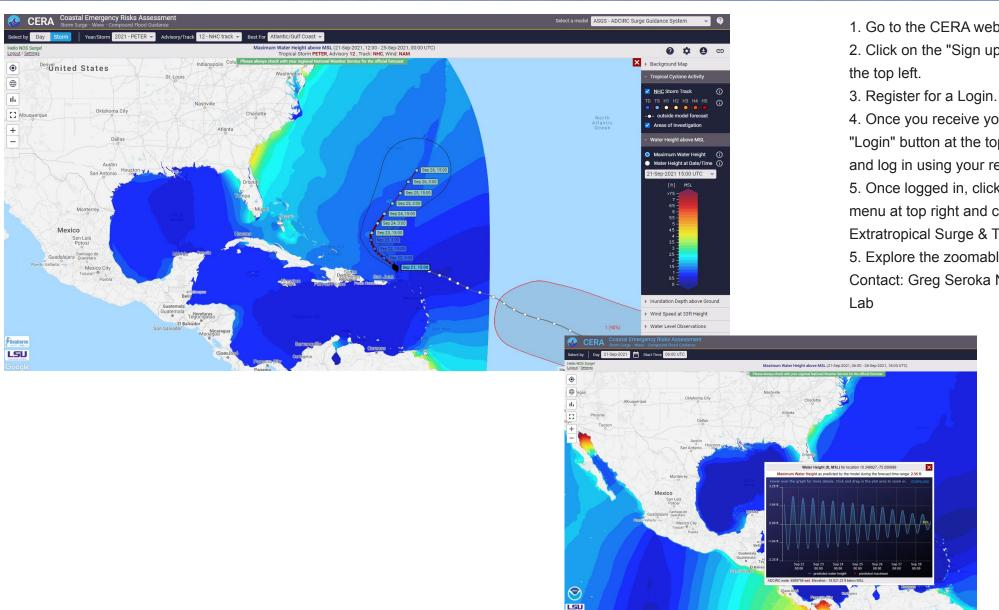




Guam\*



## How to access Global ESTOFS results



- 1. Go to the CERA web portal at <a href="https://cera.coastalrisk.live">https://cera.coastalrisk.live</a>
- 2. Click on the "Sign up" link next to the red "Login" button at
- 4. Once you receive your login credentials, click on the red "Login" button at the top left of <a href="https://cera.coastalrisk.live">https://cera.coastalrisk.live</a> and log in using your registered username and password.
- 5. Once logged in, click on the "Select a model" dropdown menu at top right and click on "ESTOFS - NOAA Extratropical Surge & Tide"
- 5. Explore the zoomable web interface! Contact: Greg Seroka NOAA Coast Survey Development

