

United Nations Intergovernmen Educational, Scientific and Oceanographic Cultural Organization Commission

> OCEAN INFO HUB LAC region

> > Frederico Saravia Nogueira IOC Vice-chairperson



Sixteenth Session of the IOC (of UNESCO) Sub-Commission for the Caribbean and Adjacent Regions Virtual Meeting



iocaribe.ioc-unesco.org

Ocean InfoHub Project

The project aims to develop interoperability between existing information systems, thus improving the flow of oceans information, data and knowledge products to end users

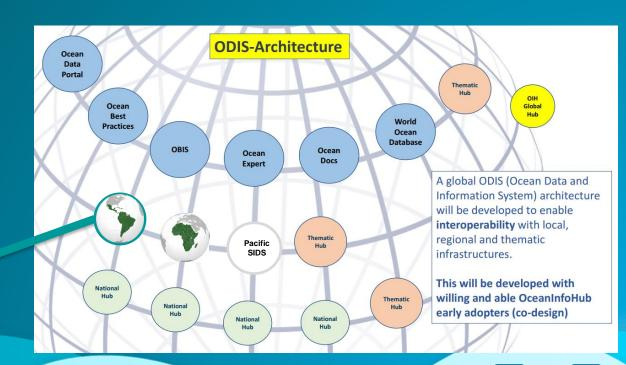
Latin America and the Caribbean region – LAC (one of three pilot regions)

Educational Scientific and

Cultural Organization

Oceanograd

Commission



IOCARIBE XVI


Sixteenth Session of the IOC (of UNESCO) Sub-Commission for the Caribbean and Adjacent Regions @IOCARIBEOCEAN

Ocean InfoHub Project LAC region at ODIS

Development of an IOC_Unesco clearing house mechanism (CHM) for the transfer of marine technology (TMT) powered by a proof-of-concept **ODIS** architecture.

The IOC Ocean InfoHub Project (OIH) is a new initiative to streamline access to ocean science data and information for management and sustainable development.

In this context, **Caribbean Marine Atlas - CMA** is a component of regional node that provides a "**Metadata Catalogue for spatial information at Caribbean region**" and a collection of interest documents related to the maps (**Geospatial information**).





IOCARIBE XVI

Sixteenth Session of the IOC (of UNESCO) Sub-Commission for the Caribbean and Adjacent Regions

Ocean InfoHub Project LAC region

IOC/UNESCO IOCARIBE Secretariat, is working together with partners, and has been actively working on identifying early stage partners who are ready to test the ODIS-architecture proof-of-concept. A number of events and meetings have taken place to raise awareness of the project in the LAC region, and to bring new partners into the co-design process.

Based on this, INVEMAR (*Colombia*) developed a **pilot In the context** of the Caribbean Marine Atlas (CMA-II) project.

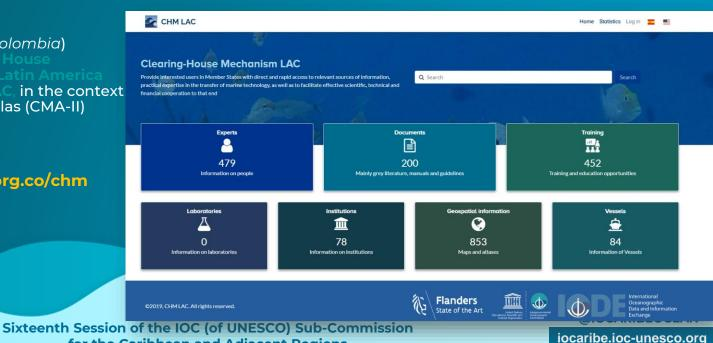
http://portete.invemar.org.co/chm

Oceanographi

Commission

Educational Scientific and

Cultural Organization



for the Caribbean and Adjacent Regions

Ocean InfoHub Project LAC region

Data types

- People (researchers, youth, local communities)
- Organizations (Govermental & Private Sector)
- Documents
- Spatial data / maps
- Training opportunities
- Vessels (research opportunities)
- Projects



- OIH LAC is working to increase partnership (co-design) through testable operation
- Include pull and push resources to other nodes under automatically recognized usage conditions/licences
- Technical team will participate in co-develop the ODIS Arch
- Will develop interoperability prototype using ODIS Arch





IOCARIBE XVI

Sixteenth Session of the IOC (of UNESCO) Sub-Commission for the Caribbean and Adjacent Regions



United Nations Educational, Scientific and Cutlural Organization

MUCHAS GRACIAS

THANK YOU

MERCI BEAUCOUP





iocaribe.ioc-unesco.org

@IOCARIBEOCEAN